

# ACTIVITIES ON GEOGRAPHICAL NAMES IN LITHUANIA

РАБОТЫ ПО ГЕОГРАФИЧЕСКИМ НАЗВАНИЯМ ПРОВОДИМЫЕ В ЛИТВЕ

Jurgita Špūraitė Ramūnė Žygaitė National Land Service under the Ministry of Agriculture



Implementing the Resolution 2018 June 14 of Seimas of the Republic of Lithuania, the Government of the Republic of Lithuania announced 2019 the Year of Place Names.

2019 January 16 Government of the Republic of Lithuania adopted a plan for commemoration of place names.

The plan includes:

- Cultural, educational and immortalization activities;
- Scientific conferences and seminars;
- Publicity and publishing activities;
- Systematization and compilation of data.



The cultural, educational events and activities, scientific conferences and seminars, data collection and systematization, publicity and publishing provided in the plan emphasize the importance of historical place names and the meaning of place names. This emphasizes the ethnological, linguistic, historical, cultural and other important information contained in the old names of villages and homesteads, which should be protected as a part of Lithuanian and world cultural heritage.



A plan to commemorate the Place Names Year 2019 prepared by the Ministry of Culture, together with other institutions and organizations, will be implemented by over fifty promoters:

- Numerous municipalities in the country, their cultural centers, museums, libraries
- Institute of the Lithuanian Language
- State Commission of the Lithuanian Language
- State Language Inspectorate,
- Council for the Protection of Ethnic Culture
- Center of Registers
- Lithuanian National Radio and Television
- National Land Service
- Ministries and other institutions.

As part of the Place Names Commemoration Plan, maps of extinct place names were created, extinct villages were immortalized by signage, expeditions for the collection of place names and local history, involving pupils and youth, were held. Series of events, documentary and photo exhibitions were dedicated for the Year of the Names.





The Lithuanian Radio and Television website hosted the election of the most beautiful Lithuanian place name this year.

The initiative to collect the most beautiful place names in the country aims to emphasize the ethnological, linguistic, historical and cultural value inherent in the old names of villages and homesteads, to acknowledge them as part of the cultural heritage of Lithuania and the world.

There are currently more than 21 thousand place names in the Lithuanian Address Register. Some of them denote already extinct towns or villages that were mentioned on Lithuanian maps some decades ago.

The Center for Registries has selected the 15 most interesting place names in the country and submitted them to the internet for voting. The Center of Registers has also prepared virtual maps of historical place names.



NŽT

The selected place names fall into two categories: extinct and still existing.

In the election of the most beautiful place names triumphed: The category of extinct names: The category of

- Žemuogynės vienkiemis (Lith. žemuogė 'wild strawberry'; -ynė – suffix 'place'; vienkiemis 'farmstead');
- Vilko miško kaimas (Lith. 'wolf's forest village');
- Margų Tupikų kaimas (Lith. margas 'colorful, patterned'; Lith. tupikas 'the one who is squating / sitting)')

The category of existing names:

- Pelėdnagiai (Lith. *pelėda* 'owl'; *nagai* 'fingernails');
- Žvaigždžiakalnis (Lith. žvaigždė 'star'; kalnas – 'hill');
- Čiūdai (Slav. чудо 'wonder').





On June 12, 2019, there was a public discussion "Toponyms: Data, Access, Benefits" organized by the state enterprise "GIS-Centras" together with partners National Land Service and Vilnius University Library.

The event aimed to bring together place-name data providers, coordinating authorities and data users for discussion. The purpose of this discussion was to promote sharing, opening up and wider use of place-name data.





During the event the official spatial data set of Lithuanian place names was presented, experts and place name enthusiasts from various organizations – Vilnius University, Institute of the Lithuanian Language, Vilnius City Municipality, SE Center of Registers, SE GIS-Center, Lithuanian Cartography Society, association "Open Source for Lithuania", providers of place names data for the Lithuanian Spatial Information Portal.

Two expert discussions took place:

- the first discussion on the creation, coordination, data sharing initiatives and benefits of place names data and related services;
- the second is about combining forms of place names, obtaining data on place names, the benefits of customization, and the value created.





Law on Geodesy and Cartography of the Republic of Lithuania (No. IX-415, 28-06-2001)

**Competence of the Ministry of Agriculture** in the fields of geodesy, cartography and compilation of state geo-referenced spatial data sets: policy making, methodological leading, planning, supervision of ongoing works, etc.

#### The Minister of Agriculture approves:

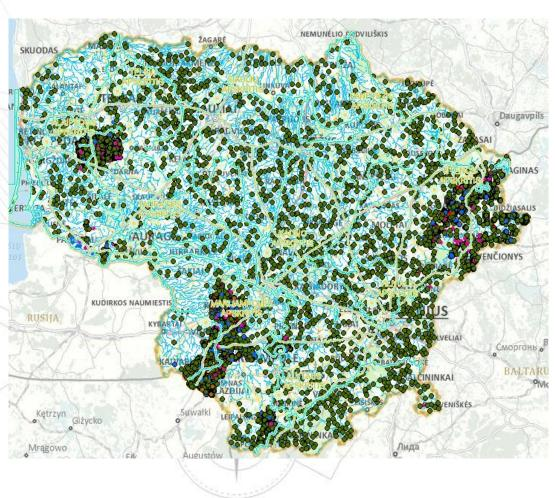
- The Program of the State Geodetic Base Management and Regional Mapping
- The List of National Spatial Data Sets and Maps



## SPATIAL DATA SET OF GEOGRAPHIC NAMES

#### Geographic names data set totalling abaut 120 thousands objects:

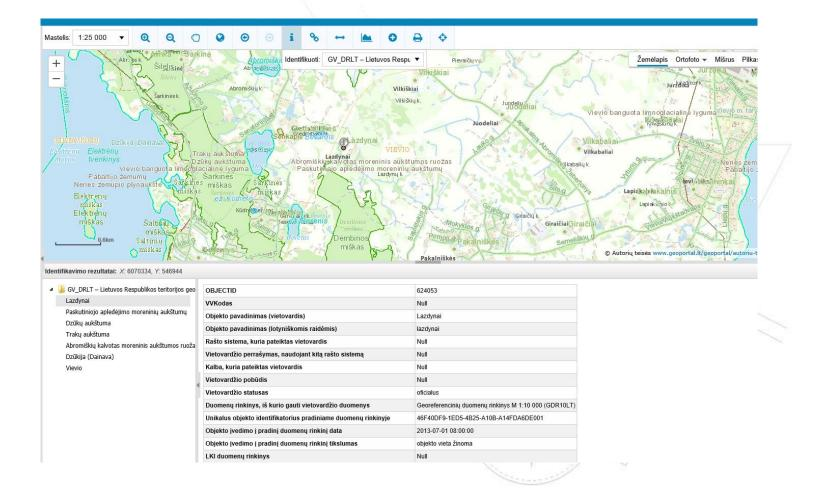
- Administrative units 493
- Settlements 23615
- Hydrography 17022
- Relief 3543
- Protected areas 4679
- Buildings 148
- Transport network 48783
- Land covers 18593
- Other 2429



NŽT

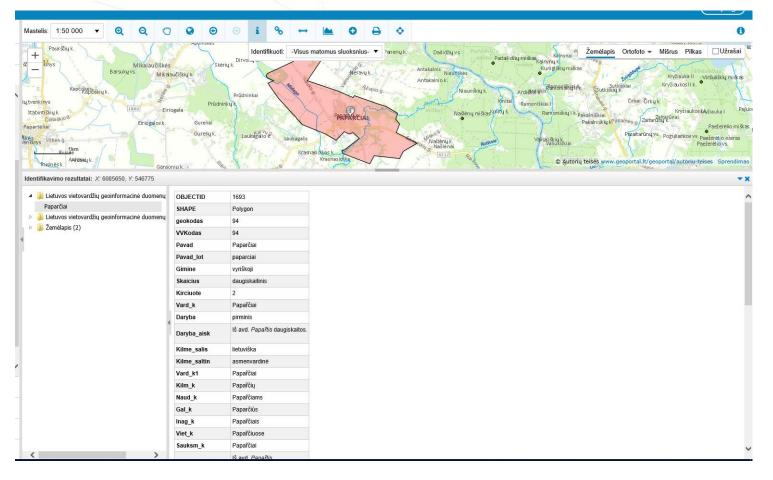


#### **GEOREFERENCIAL BASE CADASTRE** – 79% (HYDROGRAPHY, SETTLEMENTS)





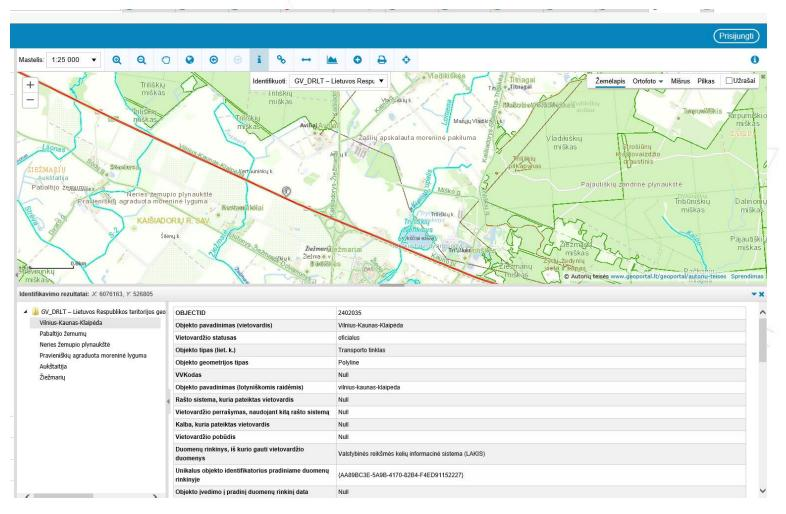
### THE INSTITUTE OF THE LITHUANIAN LANGUAGE PLACENAMES GEOINFORMATION DATABASE – 14% (HYDROGRAPHY, SETTLEMENTS)



## SPATIAL DATA SET OF GEOGRAPHIC NAMES DATA SOURCES

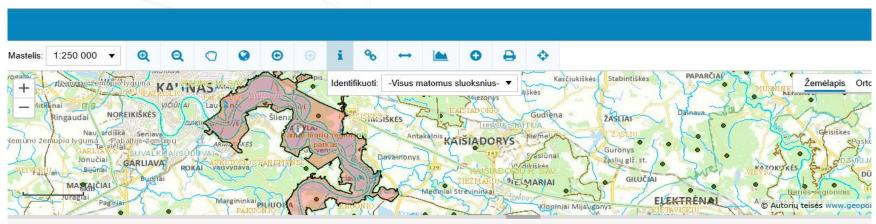


### STATE IMPORTANCE ROADS INFORMATION SYSTEM, LITHUANIAN ROAD ADMINISTRATION (TRANSPORT NETWORK)





#### REGISTER OF CULTURAL HERITAGE, THE DEPARTMENT OF CULTURAL HERITAGE (LAND COVERS - NATIONAL AND REGIONAL PARKS, STATE RESERVES, NATURAL AND CULTURAL MONUMENTS)



Identifikavimo rezultatai: X: 6080067, Y: 508556

GV\_DRLT - Lietuvo

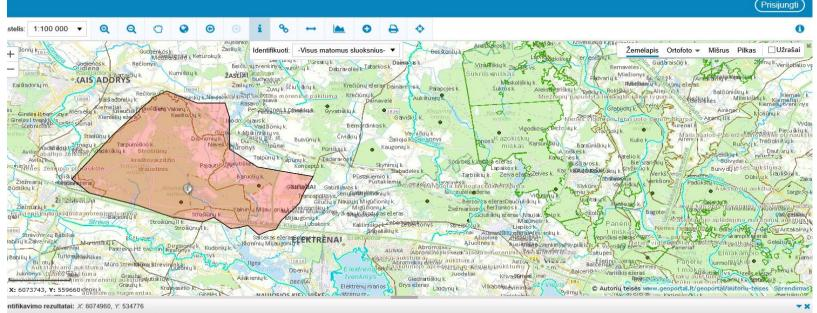
Kauno marių region Kauno HE tvenkinys Pabaltijo žemumų Suvalkija (Sūduva) Aukštosios Panemu Kauno HE Lietuvos vietovardž Žemėlapis (1) DCA2AE00-D25F-4E

4

vos Respublikos teritorijos geo	OBJECTID	169678
ninis parkas	Objekto pavadinimas (vietovardis)	Kauno marių regioninis parkas
/s ) unės	Vietovardžio statusas	oficialus
	Duomenų rinkinys, iš kurio gauti vietovardžio duomenys	Saugomų teritorijų kadastras (STK)
	Objekto tipas (liet. k.)	Saugomos vietovės
	Objekto geometrijos tipas	Polygon
lžių geoinformacinė duomenų	VVKodas	Null
	Objekto pavadinimas (lotyniškomis raidėmis)	kauno mariu regioninis parkas
E61-A2F8-E1FFA9C1F8EE	Rašto sistema, kuria pateiktas vietovardis	Null
	Vietovardžio perrašymas, naudojant kitą rašto sistemą	Null
	Kalba, kuria pateiktas vietovardis	Null
	Vietovardžio pobūdis	Null
	Unikalus objekto identifikatorius pradiniame duomenų rinkinyje	070000000021
	Oktober berdiere berediet der eine stehtet det	A 8



### MAP OF THE GEOMORPHOLOGIC DISTRICTS, THE LITHUANIAN GEOLOGICAL SURVEY (HIGHLANDS, PLATEAUS, LOWLANDS, ETC.)



GV_DRLT – Lietuvos Respublikos teritorijos geo Strošiūnų kraštovaizdžio draustinis	OBJECTID	169909
	Objekto pavadinimas (vietovardis)	Pajautiškių zandrinė plynaukštė
Pabaltijo žemumų	Vietovardžio statusas	kita
Neries žemupio plynaukštė Pajautiškiu zandrinė plynaukštė	Duomenų rinkinys, iš kurio gauti vietovardžio duomenys	Lietuvos geomorfologinio rajonavimo žemėlapis M 1:400 000 (sudarytojas Lietuvos geologijos tarnyba, 2000)
Aukštaitija	Objekto tipas (liet. k.)	Reljefas
Žiežmarių	Objekto geometrijos tipas	Polygon
📙 Lietuvos vietovardžių geoinformacinė duomenų 🗂	VVKodas	Null
📙 Žemėlapis (1)	Objekto pavadinimas (lotyniškomis raidėmis)	pajautiskiu zandrine plynaukste



### Map of the Ethnographical Regions, the Ethnic Culture Council



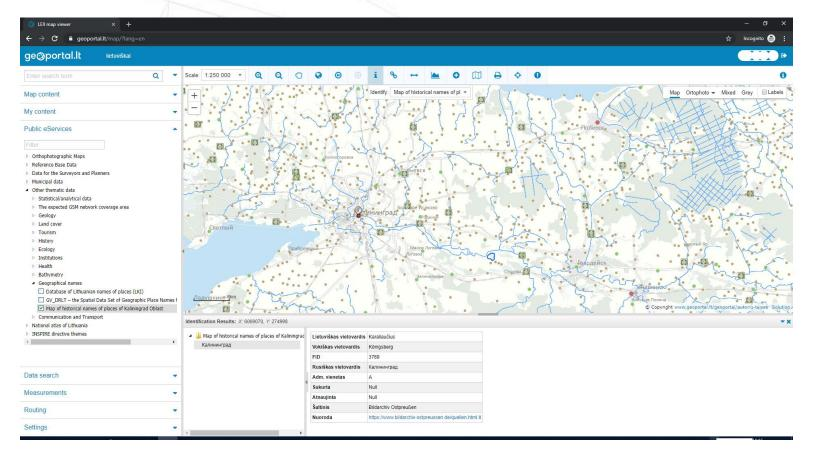
## MAP OF HISTORICAL NAMES OF KALININGRAD OBLAST



Historical place names of the Königsberg region were collected and a map created by private initiative.

The map contains the place names of Baltic languages dating back to the 13th century. Each place name is evidenced in historical sources.

The map is available through the Lithuanian Spatial Information Portal.



## SPATIAL DATA SET OF GEOGRAPHIC NAMES



#### Improvement of Geographic names data set and service in 2019:

- Get a unique link (URL) of a place name object. Use the link to locate and display the object on a map. Share the link;
- Select a predefined group of place names by their type for review;
- Reuse (for information system developers) the GV\_DRLT web search service in three different, most commonly used interactive web mapping libraries (Leaflet, OpenLayers, ArcGIS JavaScript);
- Geographic names database spatial data set is filled in with new information.





**THANKS FOR YOUR ATTENTION** СПАСИБО ЗА ВНИМАНИЕ PALDIES PAR JŪSU UZMANĪBU **AITÄH TÄHELEPANU EEST ДЯКУЮ ЗА ВАШУ УВАГУ** ДЗЯКУЕМ ВАМ ЗА ЎВАГУ **DZIĘKI ZA UWAGĘ AČIŪ UŽ DĖMESI**